City of Bellbrook

Resolution No. 2018-C

A Resolution Approving the Combination of Lots #3, 4 &18 at 22 South Main Street into a Single Lot and the Splitting of this Single Lot into Lots #3A and 18A.

WHEREAS, the City of Bellbrook's consulting engineer and the Bellbrook Planning Board have recommended approval of the combination of Lots #3, 4 & 18 at 22 S. Main St. into a single lot; and

WHEREAS, the City of Bellbrook's consulting engineer and the Bellbrook Planning Board have recommended approval of the new single lot at 22 S. Main St. into a Lots #3A and 18A; and

WHEREAS, the City of Bellbrook Subdivision Regulations stipulate that changes to a recorded plat shall be approved by action of the Bellbrook City Council.

Now, Therefore, the City of Bellbrook Hereby Resolves:

Section 1. That the combination of Lots #3, 4 & 18 at 22 S. Main St. is hereby approved for recording purposes.

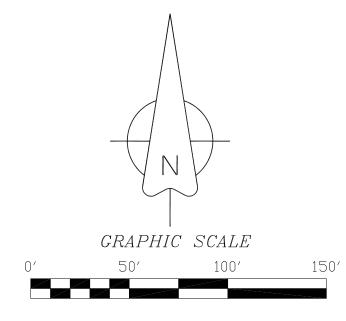
Section 2. That the splitting of the combined single lot at 22 S. Main St. into Lots #3A and 18A is hereby approved for recording purposes.

Section 3. That the Mayor and Clerk of Council are authorized to affix their signatures to the revised record plan.

Section 4. That this resolution shall take effect and be in force forthwith.

Robert L. Baird, Mayor

Jami L. Kinion, Clerk of Council



SCALE: 1'' = 50'

LEGEND

- \clubsuit I.P. Set = 3/4" Iron Pin Set W/Surveyor Cap
- \bullet P.K. Spike Set

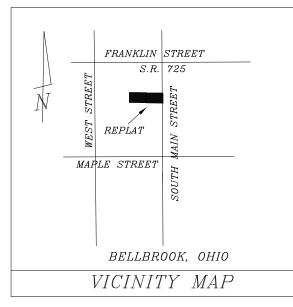
◆ 4" Fence Corner Post

-*-* 6' Wood Privacy Fence

- Power Pole

3 Original Bellbrook Town Plat Lot Number

Existing Zoning B-4 Central Business



NOTE:

The reference bearing for this Replat is $S = 89^{\circ}30'00'' W$, which is the bearing for West Franklin Street, as shown on a previous survey recorded in Volume 14, Page 689, of the Survey Records of Greene County, Ohio.

Notice is called to an existing wood fence along the western and southern property boundary of the lands herein Replatted. All rights of Adverse Possession of property by encroachment resulting from the fence location is hereby terminated by the recording of this Replat. Parking lots are for the joint use of occupants of and visitors to the property.

CERTIFICATION:

I hereby certify that the within Replat is based on an actual field survey and all bearings and distances are correct. I further certify that all corner monumentation or property corner reference monuments are set as shown.

Louis A. Green Registered Surveyor No. 6147 State of Ohio

Date

DEDICATION.

We the undersigned, being all those owning any interest in the land described in the within Replat and all lienholders thereon, do hereby voluntarily consent to the signing and execution of the within Replat. Any existing prescriptive easements on the land herein Replated are hereby dedicated for public utility use forever. OWNER

1.		1)
	Witness for 1) & 2)	John J. Dorn, J
		2)
	Witness for 1) & 2)	Lynne G. Dorn

NOTARY PUBLIC:

State of Ohio, County of Greene, s.s.

_, 2017, before me, the Be it Remembered, that on this _____ day of ____ undersigned, a Notary Public in and for said County and State, personally came John J. Dorn, Jr. and Lynne G. Dorn, to me known and acknowledged the signing and execution of the within Replat to be their voluntary act and deed.

In Testimony Whereof, I have hereunto set my hand and Official Seal on the day and date above written.

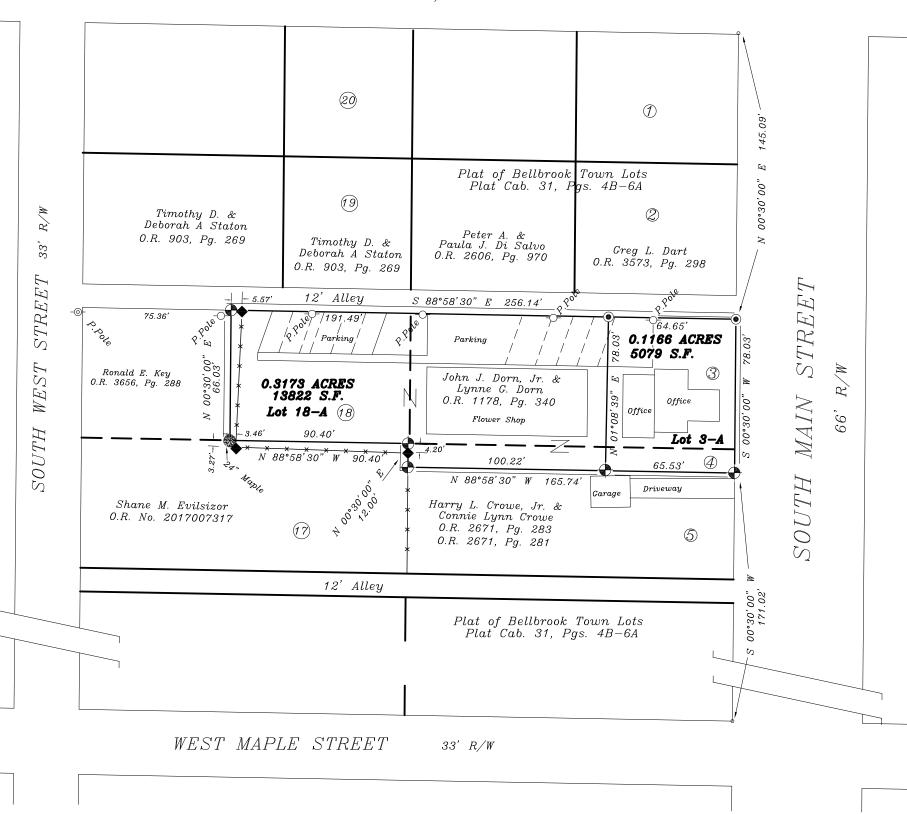
John J. Dorn, Jr., being duly sworn says that all persons and corporations, to the best of his knowledge, interested in this Replat have united in its execution.

John J. Dorn, Jr.

In Testimony Whereof, I have hereunto set my hand and Official Seal on the day and date above written.



66' R/W



Notary Public in and for State of Ohio. My Commission expires_

Notary Public in and for State of Ohio, Ohio. My Commission expires _____

WEST FRANKLIN STREET

RECORD PLAN

LOCATED IN SECTION 2, TOWN 2, RANGE 6, M.R.S., CITY OF BELLBROOK, GREENE COUNTY, OHIO AND BEING A REPLAT OF ALL OF LOT No. 3 AND PART OF LOT NO. 4 AND PART OF LOT NO. 18, OF THE PLAT OF BELLBROOK TOWN LOTS RECORDED IN PLAT CABINET 31, PAGES 4B -6A, OF THE PLAT RECORDS OF GREENE COUNTY, OHIO, AND AND CONTAINING 0.4339 ACRES (18901 S.F.).

APPROVALS

CITY OF BELLBROOK PLANNING BOARD

Louie Schatzberg, Chairman

Mark Schlagheck, City Manager

We hereby approve and accept this Replat. Signed _____, 2017.

BELLBROOK CITY COUNCIL

Robert Baird, Mayor

Jami Kinion, Clerk of Council

We hereby approve and accept this *Replat. Signed* _____, 2017.

COUNTY AUDITOR:

I hereby certify this Replat was filed on______, 2017.

Greene County Auditor

COUNTY RECORDER:

I hereby certify this Replat was filed for recording on _____,2017 and that it was recorded in Cabinet ______, Page____, of the Plat Records of Greene County, Ohio. Fee: ____

Greene County Recorder

Prepared By:

Louis A. Green and Associates 5820 State Route 734 Jamestown, Ohio 45335 937-675-6400 greenresources@att.net

Prepared For:

John J. Jr. & Lynne G. Dorn 2408 Spahr Road Xenia, Ohio 45385